



canso.org

# The future skies of Africa – communications, navigation and surveillance (CNS) technology

Africa – Day one

June, 2021


# Moderator



#### **Boni Dibate**

Director Africa Affairs, CANSO





2




# **Speakers**



Lisa Bee

Director, Air Traffic Services Inmarsat Aviation



Sachin Misra

CEO Skyware Labs



#### **Jindrich Slavik**

Portfolio Manager, Market segment ATC


Rohde & Schwarz GmbH & Co. KG





3

# Speaker



#### Lisa Bee

Director, Air Traffic Services

**Inmarsat Aviation** 







# **INMARSAT AVIATION**

### SATELLITE CONNECTIVITY FOR AFRICAN AVIATION

LISA BEE DIRECTOR, AIR TRAFFIC SERVICES

13 JULY 2021

BUILT TO FIY

CANSO Regional Focus: The Future Skies of Africa



# SATELLITE CONNECTIVITY FOR AFRICAN AVIATION

- African Aviation
- ICAO ASBU B0/B1 Satcom related elements
- Satellite communication services for safe, efficient, and environmentally sustainable ATM



# Africa

#### IMF\*

- $\circ$  6 of the 12 fastest growing economies
- Overall growth prospects among the best in world over next 5 years

#### ICAO\*\*

- Air transport is crucial for the free movement of goods, people and services
- AFI is the region with most potential for air transport growth
- Needs include regionally harmonized standards and global connectivity
- o Challenges include infrastructure and finance

\*Pre-pandemic

\*\*ICAO Aviation Infrastructure for Africa Gap Analysis, AFI Plan Secretary, April 2019

# Secretary, April 2019



### Africa

ICAO Aviation Infrastructure for Africa Gap Analysis, AFI Plan Secretary, April 2019

#### Recommendations

- Reduce errors in AIRPROX contributive factors: Mobile Communications (50%)
- Establish seamless Air Navigation Services in the AFI Region by end of 2024
- Implement ASBU Block 0 Modules (2018)
- Develop and implement a National Plan for the reduction of CO2 emissions due to international civil aviation (2022)

# BUILT TO FLY



### **ICAO ASBU B0/B1 and Satellite Communications**

**COMI-B0/2:** Aeronautical Telecommunication Network/Open System Interconnection (ATN/OSI)

COMS-B0/1: CPDLC (FANS 1/A & ATN B1) for domestic and procedural airspace

**COMS-B0/2:** ADS-C (FANS 1/A) for procedural airspace

**COMI-B1/3:** SATCOM Class B Voice and Data

COMS-B1/1: PBCS approved CPDLC (FANS 1/A+) for domestic and procedural airspace

COMS-B1/2: PBCS approved ADS-C (FANS 1/A+) for procedural airspace

**COMS-B1/3:** SATVOICE (incl. routine communications) for procedural airspace

**CSEP-B1/3:** Performance Based Longitudinal Separation Minima

**CSEP-B1/4:** Performance Based Lateral Separation Minima

### BUILT TO FLY



# Classic Aero Services -- 30 Years of Proven Capability

#### **Pioneered Future Air Navigation Systems (FANS)**

• 11,000 aircraft installed ~ 90% transoceanic wide-body air transports

Comprehensive use of FANS1/A means:

- Active surveillance in oceanic areas
- Better routes and fuel savings
- AOC tracking and flight following

CANSO Regional Focus: The Future Skies of Africa

inma

### **AERONAUTICAL SATELLITE COMMUNICATIONS FOR OVER 30 YEARS**

#### CLASSIC AERO



Communication and Surveillance over non-VHF coverage areas



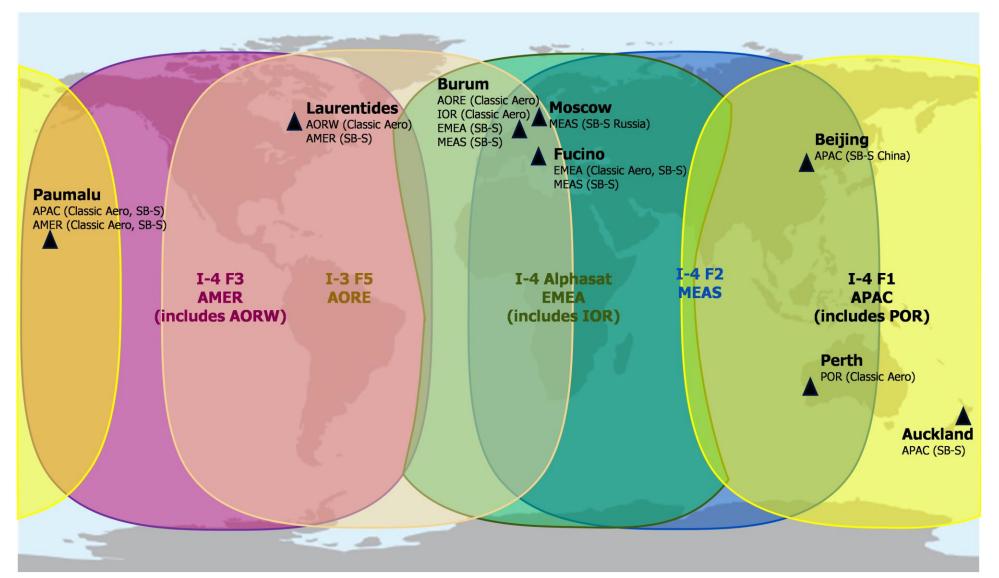
#### SWIFTBROADBAND SAFETY (SB-S) Since 2018







### Inmarsat Operational Coverage Map (Classic Aero and SB-Safety)






CANSO Regional Focus: The Future Skies of Africa



### **I-6 Constellation**

- Two Inmarsat-6 satellites developed by Airbus Defence and Space
- The I-6 satellites will support a new generation of capabilities for global safety services
- Scheduled for launch: I-6 F1 in H2 2021, I-6 F2 in 2022
  - L-band satellites that also host Ka-band payloads
- Both scheduled for commercial service introduction in 2022



### BUILT TO FLY



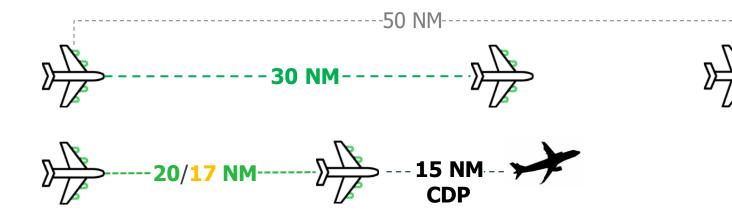


### **Benefits for Oceanic and Remote Airspace**

- FANS 1/A data link enables safer and more efficient air traffic management and increased airspace capacity
  - CPDLC: direct pilot-controller communication, fewer errors, reduced voice congestion, reduced workload for both pilot and controller
  - ADS-C: automatic surveillance, alerts controller to altitude and route deviations, reduced workload for both pilot and controller
  - CPDLC & ADS-C: enable reduced, performance-based separation minima
- Satellite voice provides clear, high-quality controller/pilot communications
  - VoIP connectivity enables fast ground to air connections and direct controller/pilot voice communications

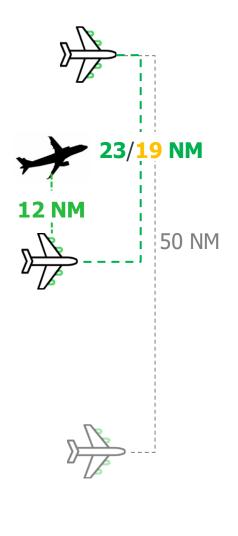
# BUILT TO FLY

## Why Are Satellite Communications And Surveillance Important?



- Performance-based Reduced Separation
- User Preferred Routes
- ADS-C Climb/Descend Procedure

Communication	Surveillance	Equipage	
CPDLC (RCP240)	ADS-C (RSP180)	FANS + RNP4 + HF backup	
CPDLC (RCP240)	ATS Surveillance System	FANS + RNP4 + HF backup	
HF		RNP10/4/2 + HF	



# BUILT TO FLY

CANSO Regional Focus: The Future Skies of Africa



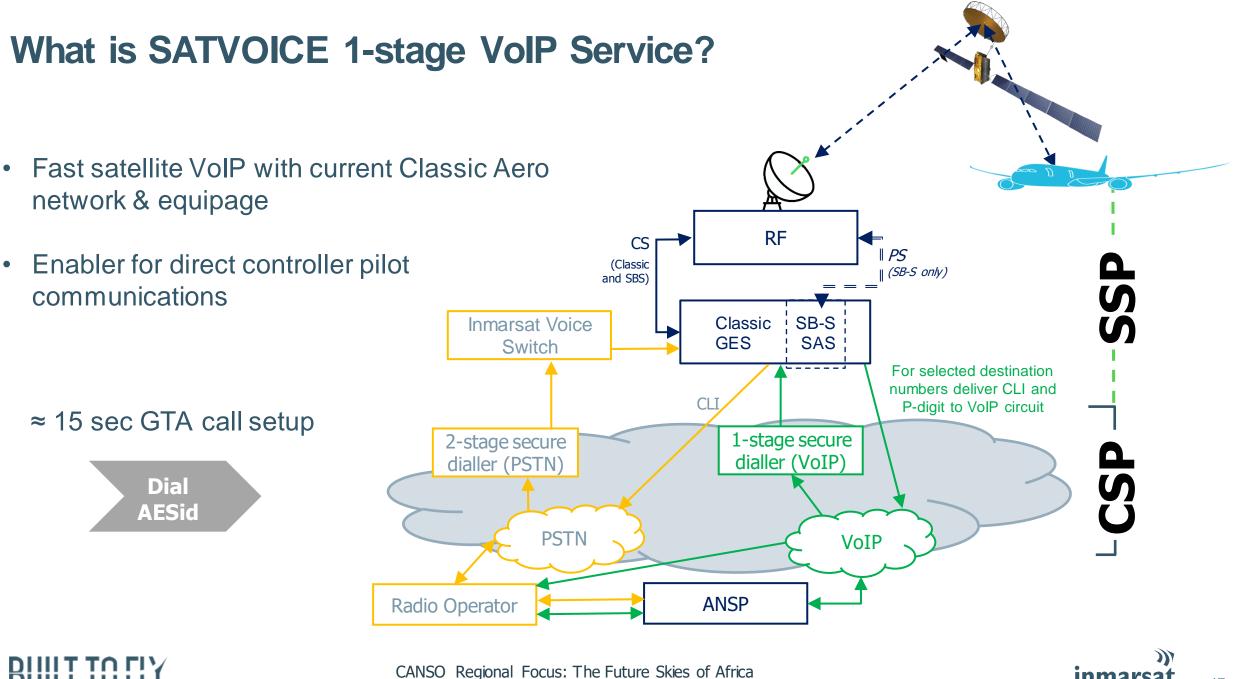
### Why Are Satellite Communications And Surveillance Important?

#### **Deviations and Non-nominal Events**

- Route and altitude conformance monitoring
- Advisory and intervention communication

#### **Distress communications**

- ADS-C 64 sec position reports
- SB-S Integral position/velocity reports to 10 sec
- SB-S Flight data recorder streaming



AEEC DLUF Forum – 02/02/21

AVIATION

### **SB-S Advanced Satellite ATM Communications**

- Exchange of 4D flight trajectories and 4D route clearances to support trajectory-based operations and air traffic flow management (ATFM)
- 4D Integral Position and Velocity Reporting (down to 10 second intervals)
- IP-based applications, e.g., flight data / flight recorder streaming, meteorological data exchange...
- Enhanced security to meet aircraft manufacturer and regulatory requirements
- Satellite-based ATM in dense continental airspace Iris program, an ESA-Inmarsat partnership
  - o ATN B1/B2 services in multilink with VDL
  - Designed to support same ATS applications; meeting RCP130/RSP160; narrow-body aircraft
  - Expanded AOC services + SATVOICE with the same equipment
  - Global infrastructure to enable services beyond Europe
  - Operational service is targeted for early 2023 (EASA certified)



### **Retrofit & Linefit SB-S**





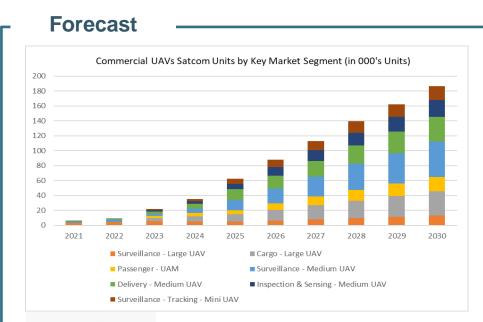


CANSO Regional Focus: The Future Skies of Africa



# **Inmarsat Commercial UAV Solutions**

Current estimates show BVLOS growth from a few thousand units in 2021 to more than one million in 2030. As UAV operations expand into more complex airspace – toward integration into controlled airspace with manned aircraft – so does the **need for robust, secure communications and multiple communication links on the vehicles** 





Honeywell

Small Form Factor Terminal



TTP – BRM-Works Solution

#### Sector









Cargo

Urban transport

#### Delivery

Surveil/Inspect.

#### Current Program

- Utilising Inmarsat L band assets for CNS/C2 in a small form factor solution (Satcom terminals: UT1, UT2, UT3)
- UT1 Terminal providers: Cobham, Honeywell and TTP Available now!
- Developing reduced CSWaP UT2 & UT3 Multi-channel Data Link Available 2022
- Supporting Global Regulations for BVLOS Commercial UAV Operations with Commercial UAV Safety Solutions
- Working strategically with partners to develop the emerging Commercial UAV Eco System

### **ICAO ASBU B0/B1 and Satellite Communications**

ASBU Elements		Classic Aero	SB-S
COMI-B0/2:	Aeronautical Telecommunication Network/Open System Interconnection (ATN/OSI)		$\checkmark$
COMS-B0/1:	CPDLC (FANS 1/A & ATN B1) for domestic and procedural airspace	√ Procedural	√ Both
COMS-B0/2:	ADS-C (FANS 1/A) for procedural airspace	$\checkmark$	$\checkmark$
COMI-B1/3:	SATCOM Class B Voice and Data		$\checkmark$
COMS-B1/1: airspace	PBCS approved CPDLC (FANS 1/A+) for domestic and procedural	√ Procedural	√ Both
COMS-B1/2:	PBCS approved ADS-C (FANS 1/A+) for procedural airspace	$\checkmark$	$\checkmark$
COMS-B1/3:	SATVOICE (incl. routine communications) for procedural airspace	$\checkmark$	$\checkmark$
CSEP-B1/3:	Performance Based Longitudinal Separation Minima	$\checkmark$	$\checkmark$
CSEP-B1/4:	Performance Based Lateral Separation Minima	$\checkmark$	$\checkmark$

### BUILT TO FLY

## **SATCOM and Future Skies of Africa**

- A key technology contributing to globally harmonized, safe, resilient, secure, efficient, and sustainable services:
  - Oceanic and Remote: CPDLC, ADS-C, SATVOICE
  - Dense Continental Airspace
  - $\circ~$  4D TBO and ATFM
  - Aeronautical Distress: Classic Aero for Satvoice and 1-minute ADS-C 4D position reports; SB-S for 4D position as fast as 10 seconds, flight recorder data streaming
    UAS and UTM
- Satellite-based technologies can complement terrestrial systems
  - $\circ~$  Accelerate the digitalization of ATM
  - o Support a coherent rationalization of the overall CNS infrastructure
    - SATCOM does not require complex ground infrastructure

### BUILT TO FLY

# THANK YOU



www.inmarsataviation.com





# The future skies of Africa – communications, navigation and surveillance (CNS) technology


Africa

SHAPINC





# Speaker



#### Sachin Misra

CEO

Skyware Labs





25





# Communications for Stakeholder Collaboration

Using technology to enhance safety and performance for aviation stakeholders

Sachin Misra, Chief Executive Officer

July 19, 2021

# GANP and ASBU



**CAPACITY & EFFICIENCY** CAO 2016-2030 Global Air Navigation Plan reasonable cost.

### Global Air Navigation Plan a framework to

- Maintain safety
- Harmonize ATM
- Remove barriers to future efficiencies
- Provide environmental gains
- At a reasonable cost

ICAO developed the Block Upgrade global framework primarily to ensure that aviation safety will be maintained and enhanced, that ATM improvement programmes are effectively harmonized, and that barriers to future aviation efficiency and environmental gains can be removed at reasonable cost.

# The epicenter of all aviation is on the runway

1/11,

5-7

# Lack of Communications





# Can lead to ...





# **Runway Condition Reporting**

- Top 5 risk identified by ICAO and EASA are runway excursion
- 50% of all fatal accidents are excursions
- The global accident rates have increased year upon year since 2016
- Many countries use different methods to report friction
- ICAO Friction Task Force created the Global Reporting Format (GRF) as a standard for worldwide implementation published in PANS-ATM
- All states are required to adopt by November 4, 2021





# Importance of GRF

- GRF is used in both take-offs and landings
- Issued by ATIS and/or AIS
- Data from the GRF is used by the crew to calculate aircraft performance and control



"[In GRF] One of the key elements to consider is the integration of all the different stakeholders at the airport to make sure that there is good understanding of the implementation and of the roles that each of those stakeholders has"

Thomas Romig, Vice President Safety and Operations, ACI World GRF Implementation practical guidance for airports in regions not affected by winter operations (June 30, 2021)

# Ever Played the Game of Telephone?



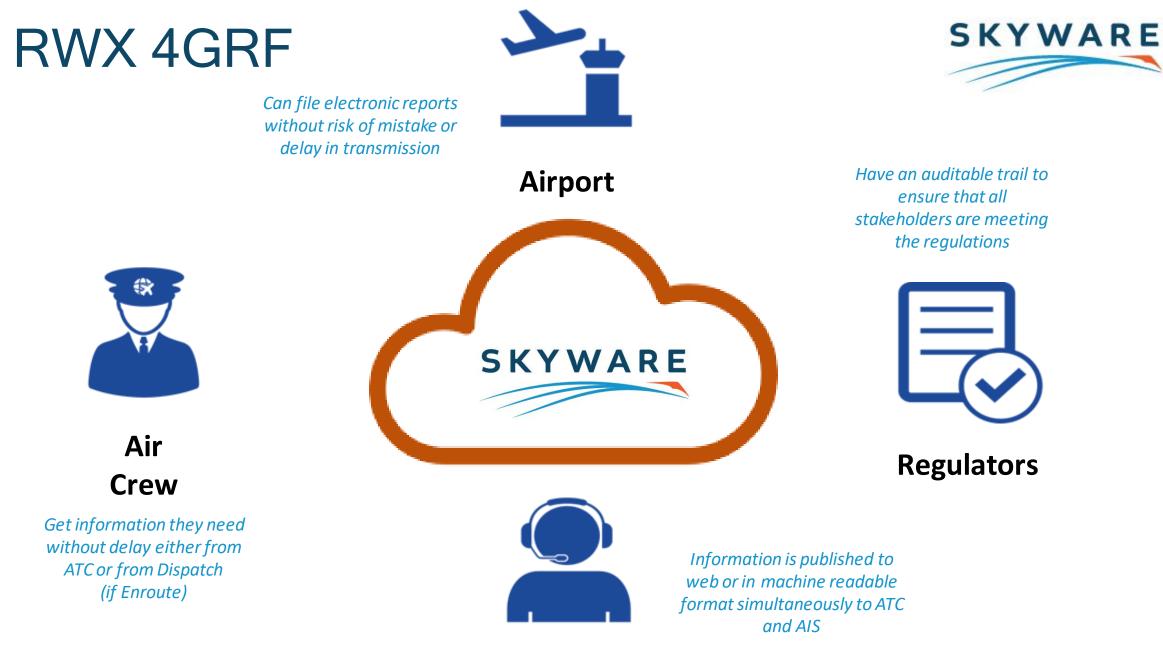


# **Aviation Stakeholders**





Each stakeholder needs to obtain and provide relevant data to ensure safety and efficiency



#### **Service Providers**







SaaS Cloud

Ease of deployment and low cos of maintenance



#### Web Forms

Mistake free forms (Web, Android)



Dashboard

Visual representation and analytical assessment of data



#### Publish/Subscribe

To any stakeholder that requires the data



AuditTrail

*Provide history of use and reports completed by user* 



Expandable

Add new airports, runways and users at your convenience



#### Compliant

Meets the ICAO GRF RCR for Winter and Tropical Condition reporting



Secure

Private managed data center ensures data protection

### ICAO GANP and RWX



Maintain Safety	
Harmonize ATM	
Remove Barriers to Future Efficiencies	
Provide Environmental Gains	

GRF is an ICAO mandate set to go in force by **November 4, 2021** to improve safety on the runway

*RWX is a cloud based tool using open REST services to provide any party with relevant data* 

*RWX is based on the latest technology and is not locked by current infrastructure* 

*RWX is an enabler for other systems (e.g. AMAN) that can be used to improve efficiency and reduce environmental impact* 

RWX is a SaaS-Cloud based solution that does not require investment in hardware, network infrastructure or customized software to use thus ensuring a very low cost to implement

### Thank You

# Please visit us at <u>www.skywarelabs.com</u>

or Email to sales@skywarelabs.com



### The future skies of Africa – communications, navigation and surveillance (CNS) technology

Africa

SHAPINC





### Speaker



#### **Jindrich Slavik**

Portfolio Manager, Market segment ATC

Rohde & Schwarz GmbH & Co. KG









Jindrich Slavik Portfolio Manager

#### ROHDE&SCHWARZ

Make ideas real



### ONE COMPANY, THREE DIVISIONS, DIVERSE MARKETS: WE ARE A RELIABLE TECHNOLOGY PARTNER

# TEST & MEASUREMENT



Wireless I Industry, Components & Research I Aerospace & Defense Testing I Automotive

	RE
Ч	EU

REVENUE	19/20
FLIR 1 451	millio

#### TECHNOLOGY SYSTEMS

Mobile Network Testing I Secure Communications I Critical Infrastructure I Government I IP Network Analytics I Broadcast, Amplifiers & Media

#### REVENUE 19/20 EUR 902 million



#### NETWORKS & CYBERSECURITY



Cloud Managed Business I Network & Security Solutions I Certified & High-Grade Crypto Solutions















### **AIR TRAFFIC CONTROL**

Communications systems for towers and centers

[back to overview]

- Integrated voice systems, from the air traffic controller's microphone to the antenna
- ► Resource optimization using virtual centers
- Designed to use in critical infrastructure using of security-by-design approach

- ► Technology overview
- ► Strong resiliency
- New operational concepts
- Increased security
- … next step

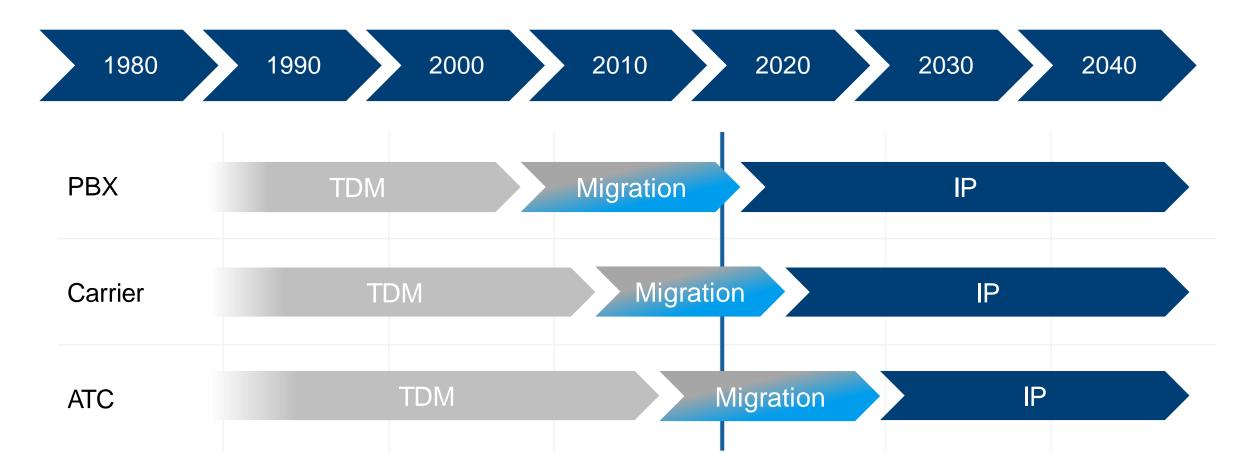


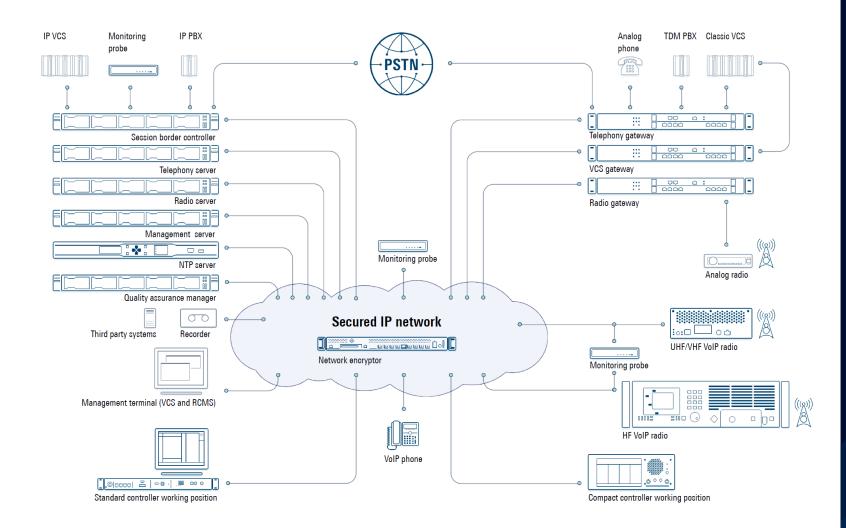
- ► Technology overview
- ► Strong resiliency
- New operational concepts
- Increased security
- ... next step



Future ready - IP technology

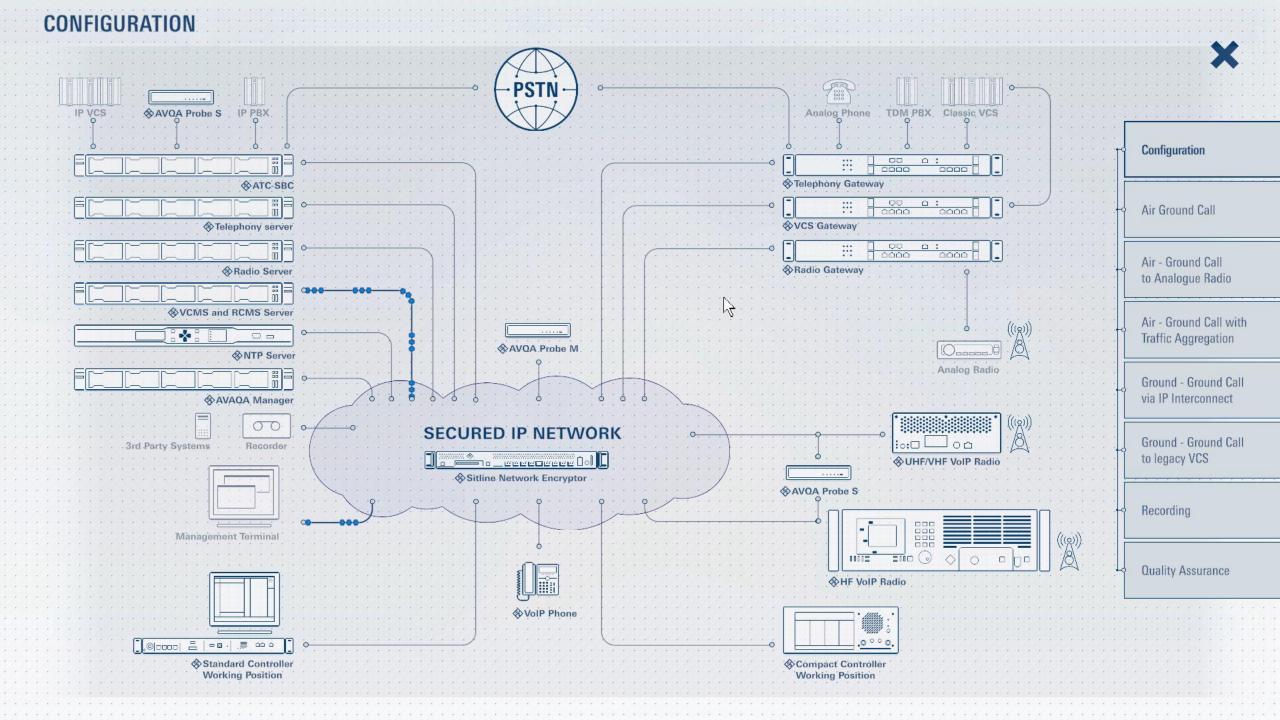
# THE WHOLE VOICE COMMUNICATIONS MIGRATES TO IP TECHNOLOGY





### FULLY IP ARCHITECTURE

- State-of-the-art technology and architecture
- Flexible implementation through a scalable setup
- Hardened security for uncompromised safety
- Remote tower and virtual center
- Easy operation using centralized management
- Versatile interfacing options



- ► Technology overview
- ► Strong resiliency
- New operational concepts
- Increased security
- … next step

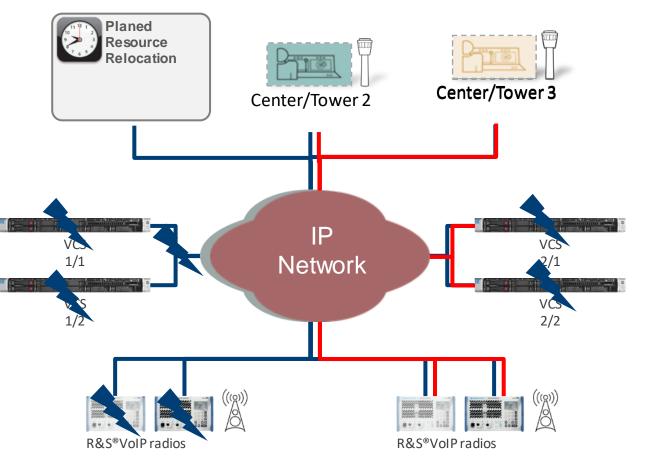


#### Future ready - IP technology

### SIGNIFICANT AVAILABILITY INCREASE AND CATASTROPHIC PROOF SYSTEM ONLY USING IP NETWORK

#### IP allows geo-redundancy on

- Network redundancy
- System redundancy
- Center redundancy
- Radio (site) redundancy



Even in catastrophic scenarios like earthquakes, floodings, black-outs ... the system keeps fully operational

- ► Technology overview
- ► Strong resiliency
- New operational concepts
- Increased security
- ... next step

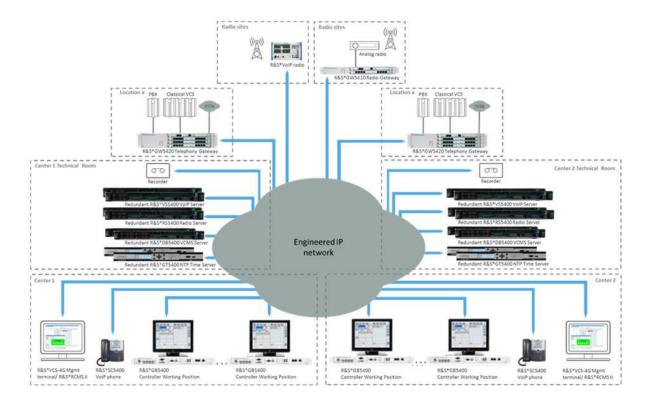



### **GET OPERATIONAL ADVANTAGE USING VIRTUAL CENTER**

#### **Functionality**

- Two or more independent voice systems share same radio and GG resources
- Roles can be allocated across the systems to particular controller
- Systems can fall back to split mode by configuration and/or in case of error

#### Technology





Joint Mode

Voluntary Split Mode



Involuntary Split Mode



Joint Error Mode (Virtual Centers configured in Quad Redundancy)

#### CROSS NATIONAL OPERATION

- One virtual center can be operated by multiple ANSPs or multiple nations
- At any time the virtual centers can be slit or joined together
- Higher availability and lower operational costs

### **EXAMPLE OF VIRTUAL CENTER**

#### Customer

 IAA / ISAVIA are well-known ANSPs controlling the North Atlantic route between Europe and the US/Canada

#### Installation

- Two ACCs with joint operation as one virtual center using CERTIUM<sup>®</sup>VCS and Series4100 HF radios
- ► In operation since 2016

#### AIR TRAFFIC MANAGEMENT OPERATIONAL CONTINGENCY PLAN NORTH ATLANTIC REGION

Effect on flights

Shanwick Radio and Iceland Radio provide joint communications for Shanwick and Reykjavik/Søndrestrøm Oceanic Areas resulting in a virtual radio station for the North Atlantic from 45N to the North Pole. Radio Operators work flights in either area, updating both Shanwick and Reykjavik Control Centres.

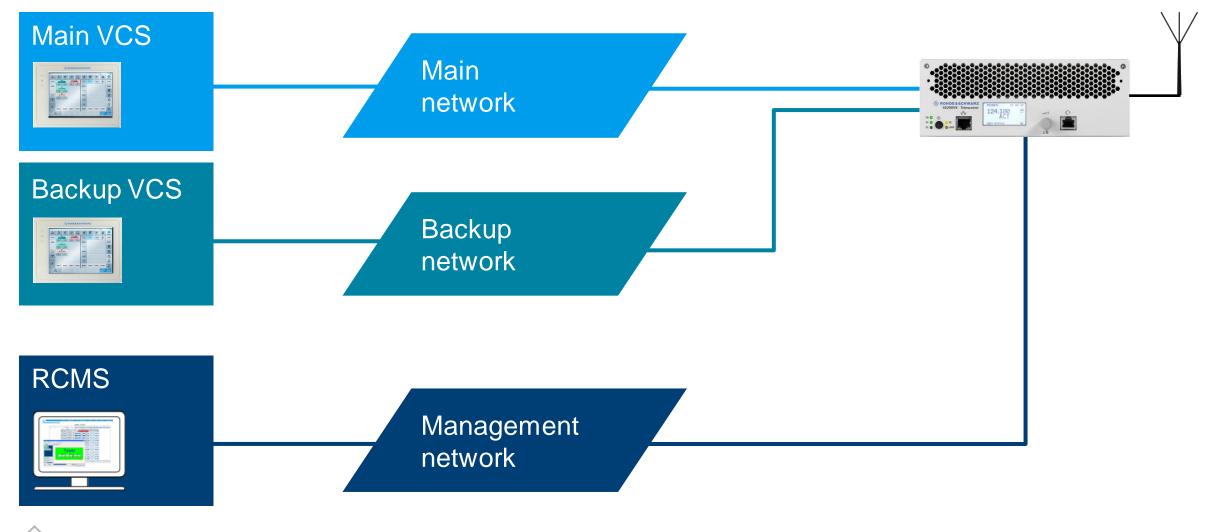
Joint Operations between Shanwick Radio and Iceland Radio increases the ability to provide a 'normal' service with assistance from adjacent aeronautical stations.



- Technology overview
- ► Strong resiliency
- New operational concepts
- Increased security
- ... next step

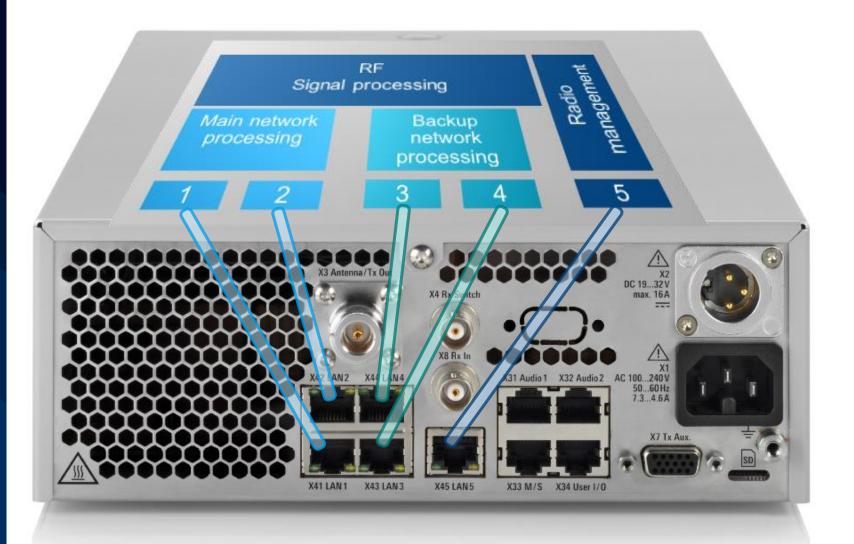


### **RADIO SYSTEM SECURITY AND REDUNDANCY**



### TRUE NETWORK SEPARATION

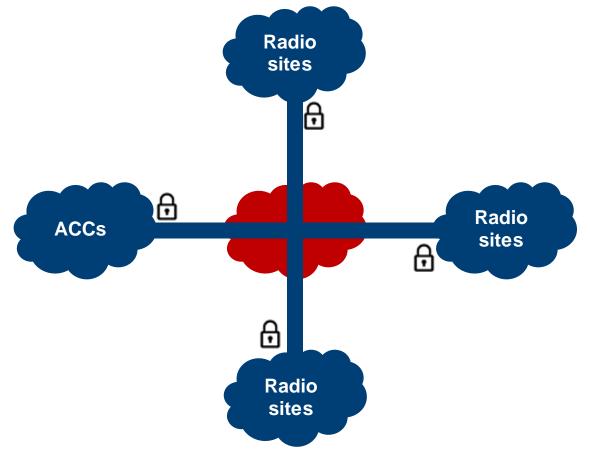
- Network separation right down to the core
- Each network is managed by independent SW and HW cores
- Security issues occurring on one infrastructure does not affect the other networks and the radio at all



#### Future ready - IP technology EASY TO IMPLEMENT INFRASTRUCTURE SECURITY IN IP NETWORKS

#### Confidentiality

- Traffic is encrypted and signed (prevents eavesdropping and manipulation)
- Intercepted data cannot be analyzed (passwords, data, management info)
- ► No data injection and manipulation possible



#### **Authenticity**

- Received data are proven to be send from another secure location
- No data injection possible

Future ready - IP technology

# **EXAMPLE OF STATE-OF-THE-ART NETWORK SECURITY TECHNOLOGIES**

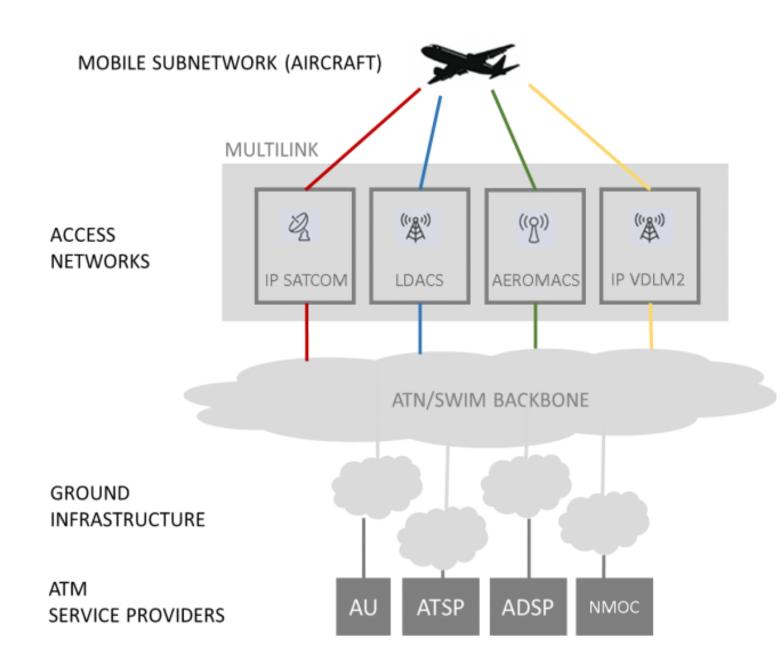
R&S <sup>®</sup> SITLine ETH	R&S <sup>®</sup> SITLine IP	R&S <sup>®</sup> TrustedVPN
		Reconstruction Reconstruction
Layer 2 stream encryption - low	Layer 3 stream encryption - low	Overlay IP VPN – flexibility – user

latency - high bandwidth

Layer 3 stream encryption - low latency – high bandwidth Overlay IP VPN – flexibility – user access

- ► IP technology
- ► Strong resiliency
- New operational concepts
- Increased security
- ► ... next step






### NEXT STEP ...

# aircraft

- New communication technologies (e.g. LDACS)
- Multilink concept
- ► New services ...
- IP based



65 Rohde & Schwarz

### The future skies of Africa – communications, navigation and surveillance (CNS) technology


Africa

SHAPING





June 21







67

June 21



#### **Speakers**







#### Lisa Bee lisa.bee@inmarsat.com

Sachin Misra smisra@skywarelabs.com Jindrich Slavik Jindrich.Slavik@rohde-schwarz.com



June 21

68

SHAPING OUR FUTURE SKIES

## THANK YOU



SHAPING OUR FUTURE SKIES