Regional Focus



Recovery goes beyond the visual: Experience remote digital tower and UTM concepts.

Thursday 17 June 2021 08:00 – 10:00 CEST

Moderator



Mr. Hai Eng Chiang Director Asia Pacific Affairs

CANSO

Speakers



Matthias Gerlich

ATM Networks Expert and Senior Sales Director ATM Civil Frequentis AG



Peter Gridling

Digital Tower Expert and Vice President Sales

Frequentis DFS Aerosense



Guenter Graf

Vice President New Business Development and Innovation Frequentis AG



Roman Stickler UTM Expert Frequentis AG

Network solutions for remote towers at very remote locations

Speakers



Matthias Gerlich ATM Networks Expert and Senior Sales Director ATM Civil Frequentis AG




Peter Gridling

Digital Tower Expert and Vice President Sales

Frequentis DFS Aerosense

ATM-grade VSAT Networks - Vitalsphere









VSAT Technology

ATM-grade Performance

Service Monitoring

S² Safety&Security



Moving up to the next level of performance, efficiency, safety and security ATM-Grade VSAT Networks



VSAT Technology GEO vs. LEO constellations



ATM-grade Performance Measurements of Service



Network Management End-to-End Service view



S² Safety & Security



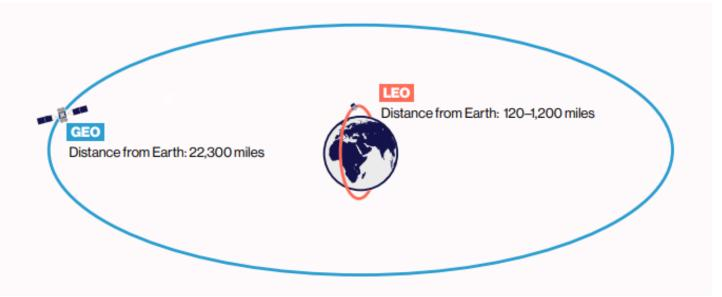
Main differences between GEO and LEO satellites

GEO Satellites

- Geostationary Equatorial Orbit
- ~ 36000 km
- Stationary above the same point on earth's surface
- Issues in polar regions (+/- 70 degrees latitude)
- High latency due to huge distance and RTT will be high ~ 500 ms

LEO Satellites

- Low Earth Orbit
- 160 2000 km
- Mega constellation for continuous global coverage
- Low latency 20 40 ms





New Satellite constellation enable RDT deployments

- High speed 50Mb/s 150 Mb/s
- Lower Cost
- 12000 satellites are already approved for 1st stage
- Easy to set-up



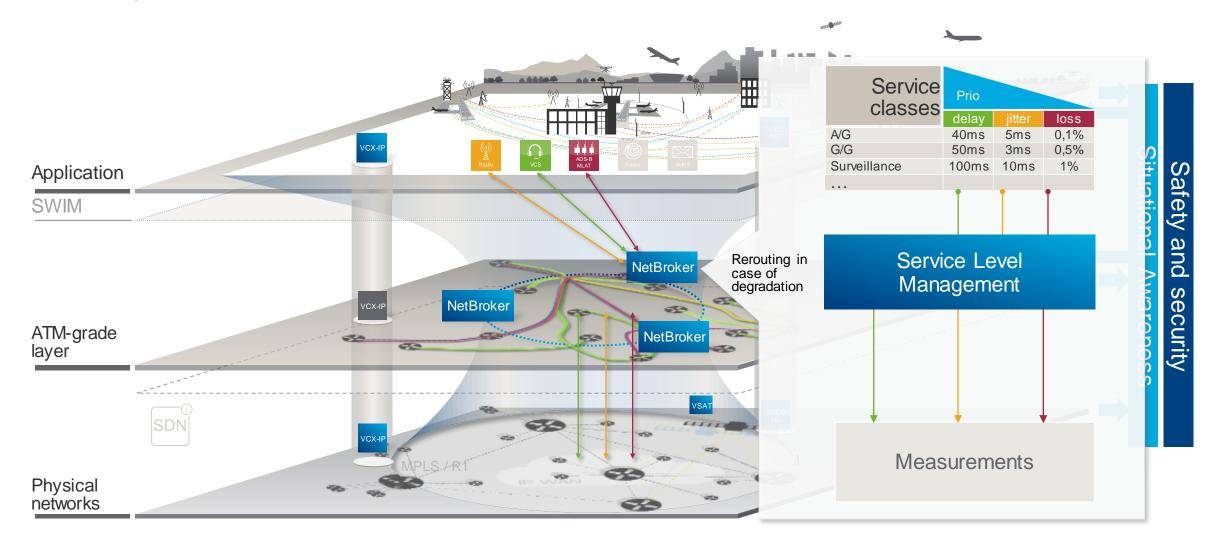






ATM-Grade Intelligence

Brokering network capacity between ATM-specific applications and non-ATM specialised backbone





Building ATM-grade networks

Service Classes Example Definition

Class	Example applications	Control based of	Max. Delay / Max. Jitter	Max. Packet Loss / Minimum BER	QoS class / Bandwidth requirements	Other capabilities	allowed MPLS 1	allowed MPLS 2	allowed VSAT
1	A/G, G/G	per call	<50ms <10ms	<0,1% < 1x10–7	EF 100% in each WAN	MOS ED-137 compliance	Yes	Yes	Yes
1	RADAR (RT-Data)	per connection	<150ms <10ms	<0,1% < 1x10–7	High prior AF 100% in each WAN	Admission control Data forking	Yes	Yes	Yes
1	Video	per connection	<50ms <10ms	<0,1% < 1x10–7	High prior AF 100% in each WAN	Admission control	Yes	Yes	Yes
2	AMHS	per class	<100ms	<0,5% < 1x10–7	AF33	Traffic shaping	Yes	Yes	Yes
2	OPMET	per class	<100ms	<0,5% < 1x10–7	AF32	Traffic shaping	Yes	Yes	NO
3	Admin	per class	<50ms <10ms	<0,5% < 1x10–7	AF25	Payload encryption	Yes	NO	NO
4	Best Effort	per class	n/a		BE elastic		Yes	NO	NO

Operational Services

Operational Applications

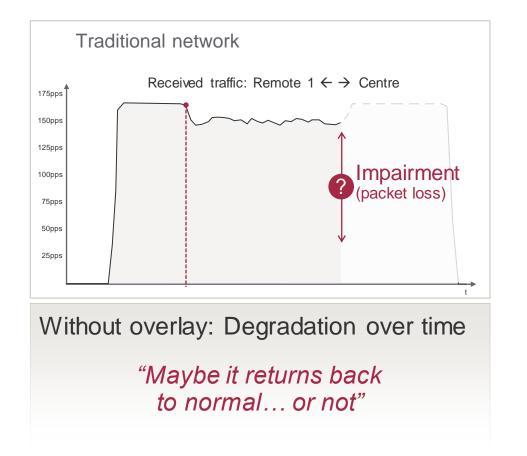
Privileged Applications

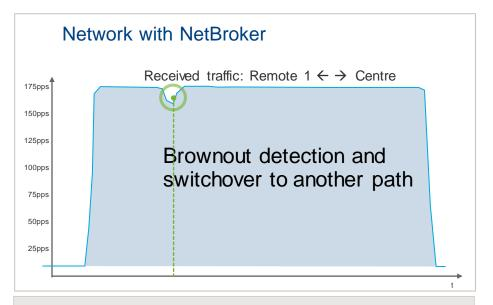
Administrative Applications



Building ATM-grade networks

Enhanced network performance with brownout detection and rerouting





NetBroker senses degradation


- → For some apps more critical than for others
- \rightarrow Can act according to app needs

Detecting degradation in quality, traffic re-routing if needed to ensure performance



Building ATM-grade networks

Taking advantage of converging IP network benefits ...

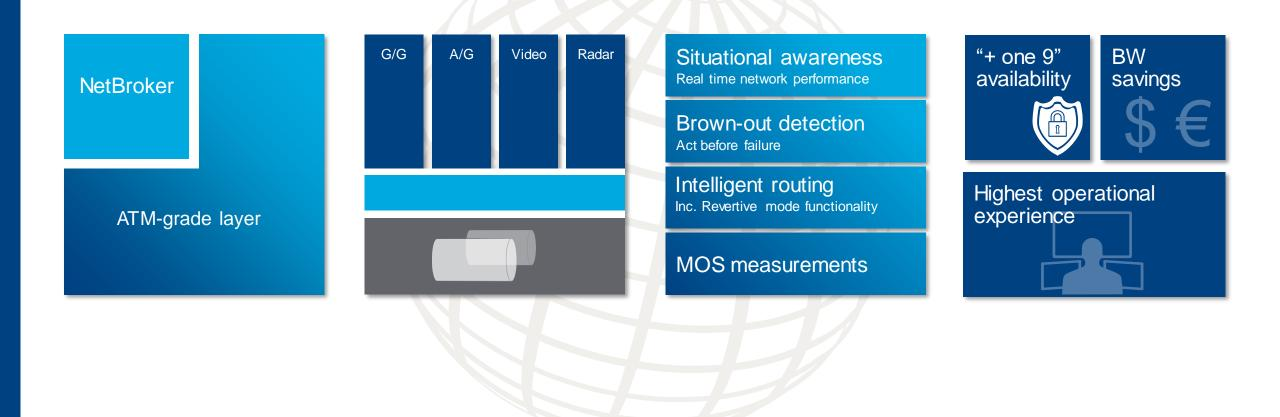


... while avoiding the related downsides for safety-critical applications



Matching network performance and application needs

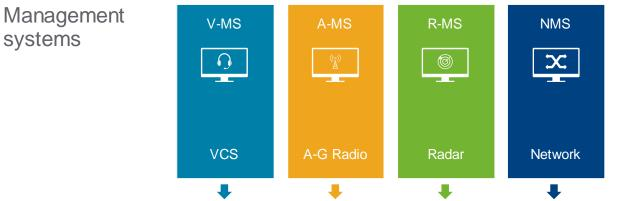
Proactively prevent failure and maximize cross-layer quality of service



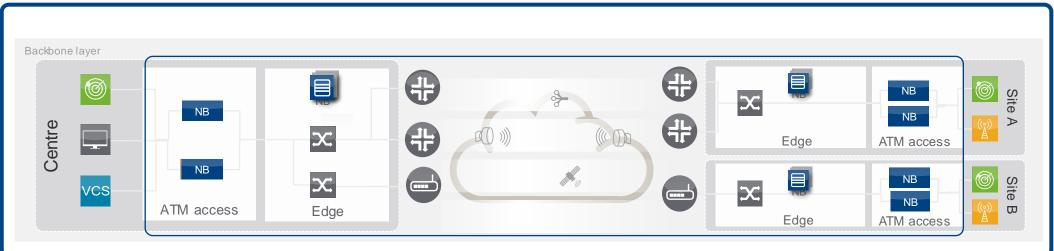


Situation ANSP operations | Typical monitoring in silos

Monitoring of ATM systems, applications and network in silos is a challenge and safety risk



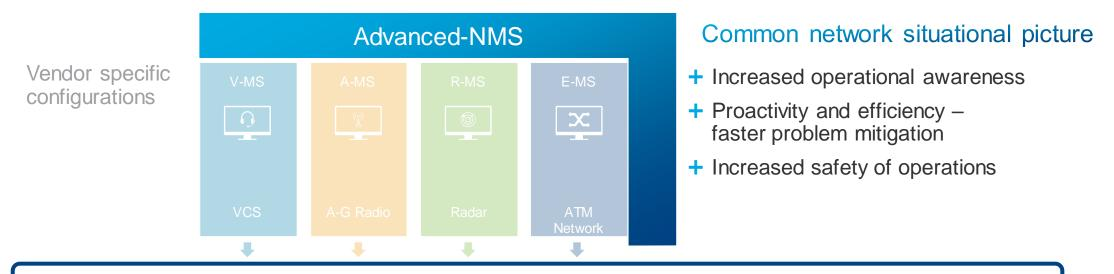
- Complex collaboration between units
- Low situational awareness (device level)
- No ATM specific measurements
- Decreased safety of operations

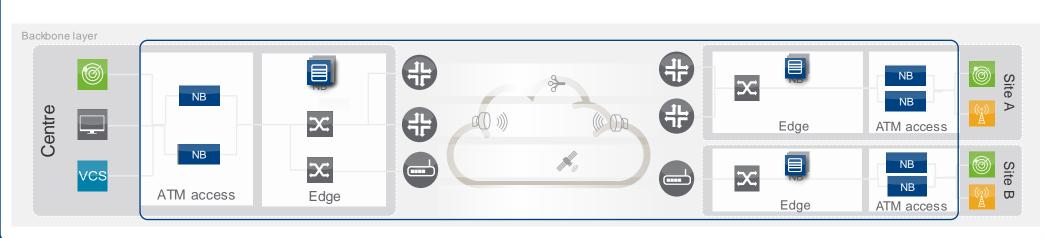




Creating a unified network situational awareness

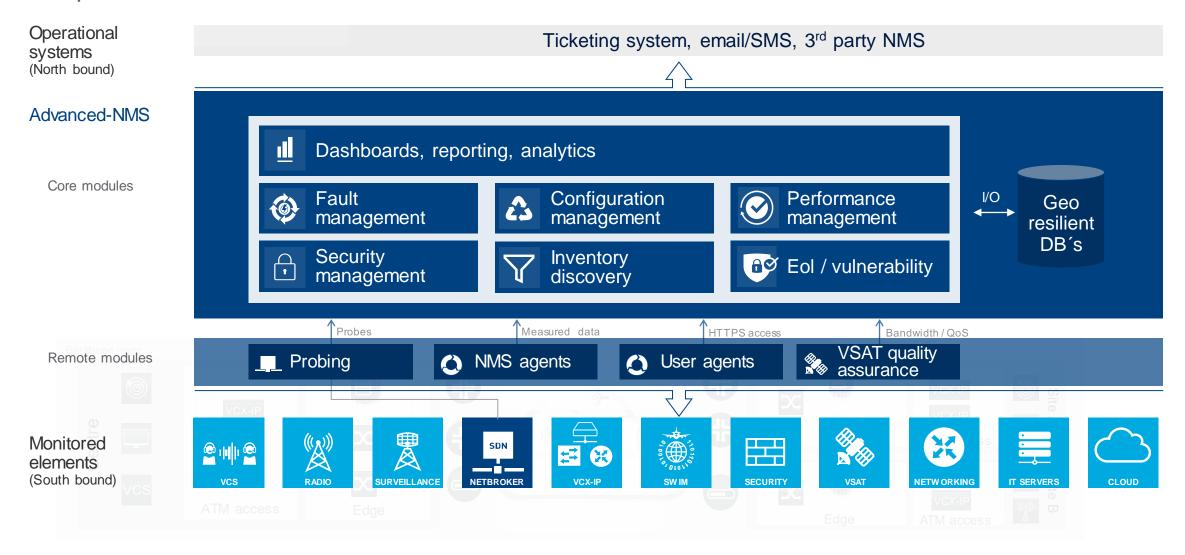
End-to-end network and system management







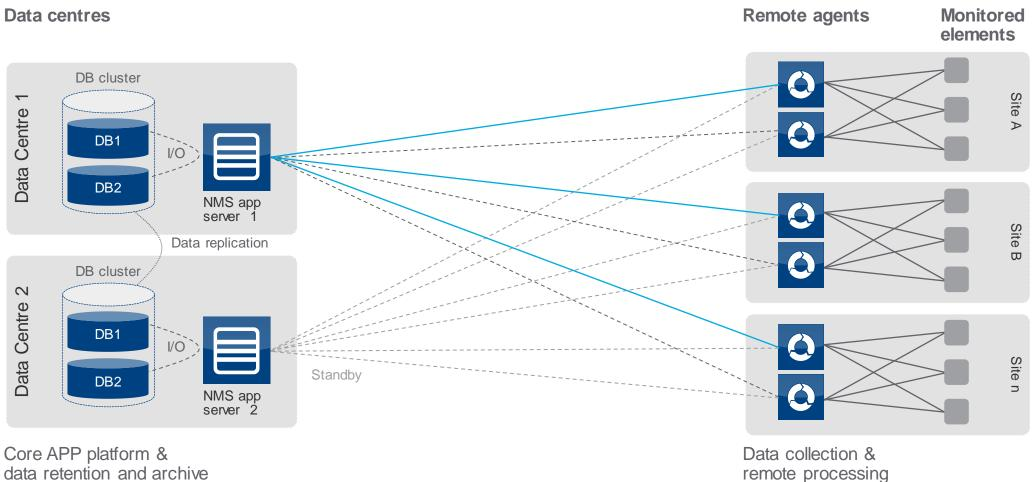
End-to-end network management for proactive and efficient ATM operations Frequentis Advanced-NMS overview





Advanced-NMS: ATM-grade design

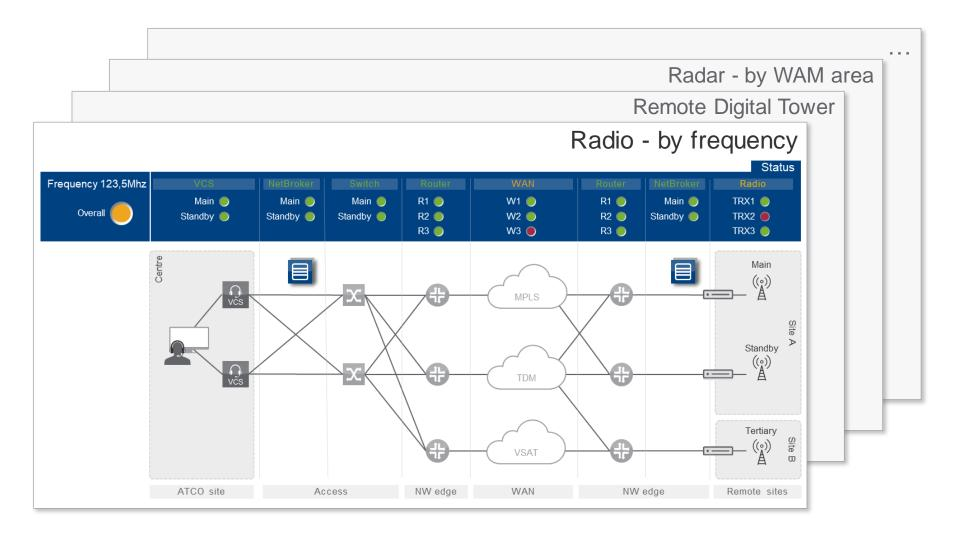
Highest availability – fully resilient



data retention and archive

End-to-end service view: correlating all measured data

Visualising logical connections and their importance for the service quality

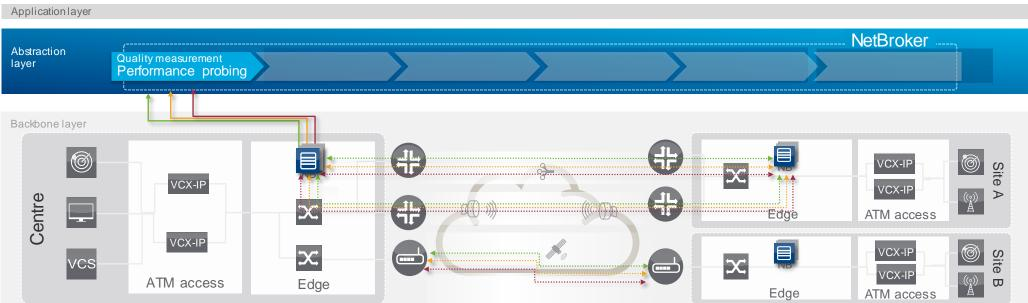




Advanced quality view leveraging NetBroker

ED-138 compliancy measurements and reporting

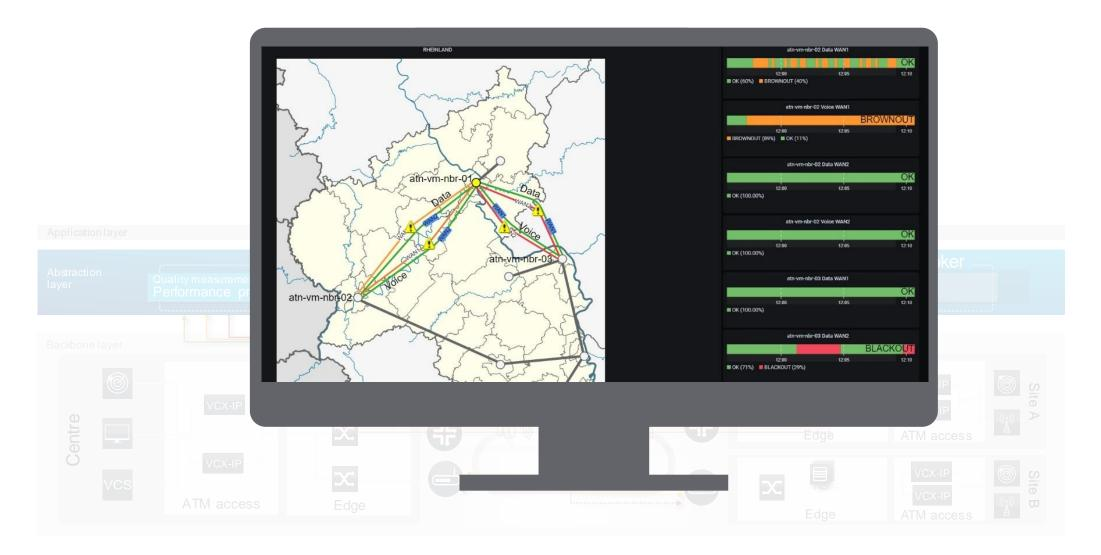






Advanced quality view leveraging NetBroker

ED-138 compliancy measurements and reporting





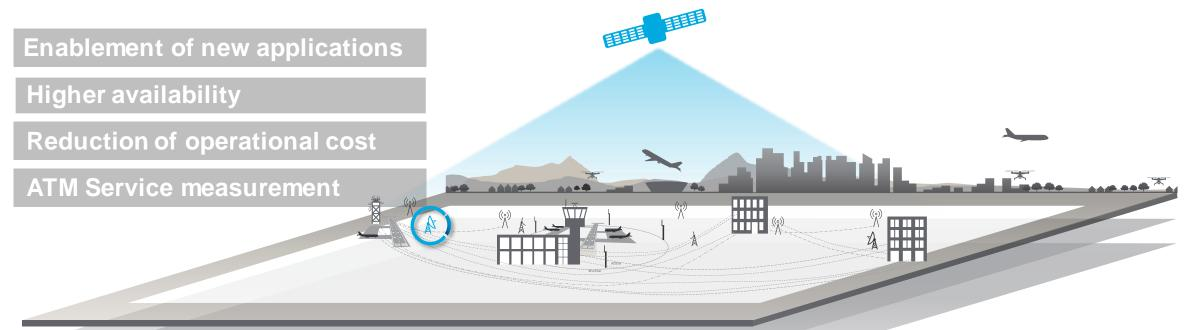
Unified network situational awareness

Reduce TCO and proactively prevent failures





Frequentis VSAT Solutions for better operational performance ATM-Grade VSAT Networks



Link Performance	Performance	Redundancy and availability	Disaster		Service	
Measurements	characteristics		recovery		Monitoring	
(FEC, Modulation, e.g.)	SLA management per site & per service	Brown-out detection	Quick deployment solutions		End-to-End services (A/G, G/G, RDT, Surveillance)	





Combine UTM and ATM for future growth and enable professional drone services

Speakers





Guenter Graf Vice President New Business Development and Innovation Frequentis AG

Roman Stickler UTM Expert Frequentis AG





FOR A SAFER WORLD

UTM solutions for the digital transformation

Agenda

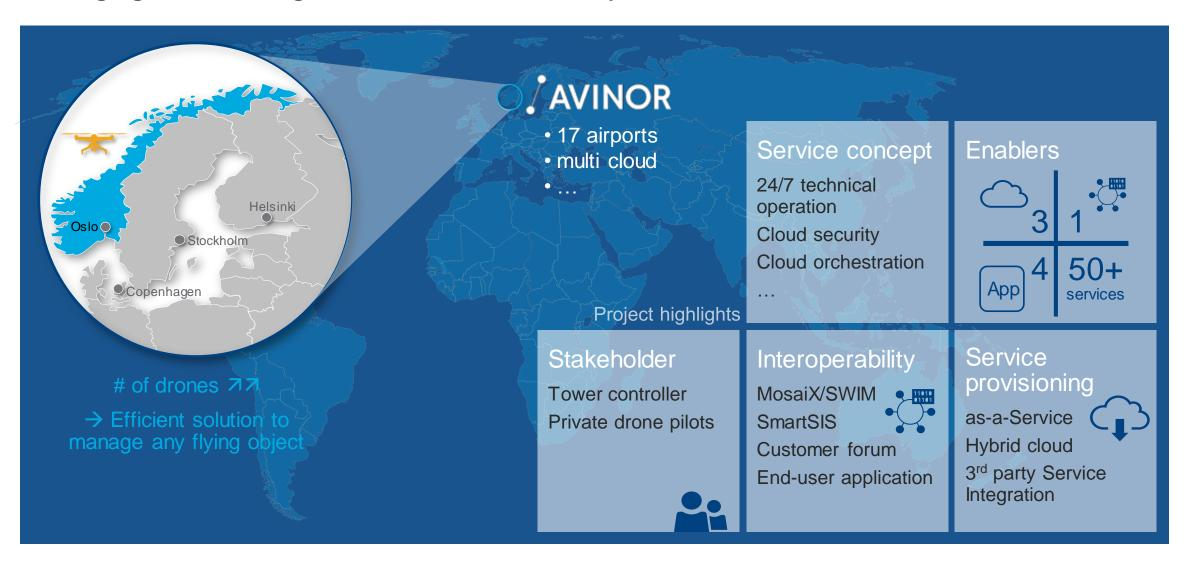
- UTM for Air Traffic Controllers The Avinor Example
- Regulation Where does Europe stand?
- Frequentis & Drones Our Mission
- Drones in Public safety an important Use-Case






First ATM/UTM integration system in the EU for Avinor

Leveraging the advantages of as-a-Service delivery



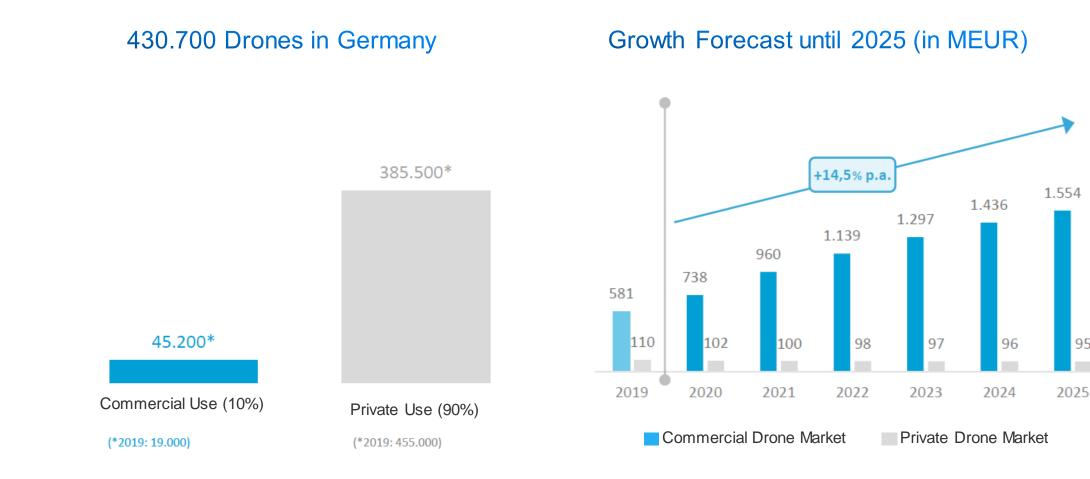




Regulation – Where does Europe stand?

Market Development

Based on Germany



Analysis of the German Drone Market, www.verband-unbemannte-luftfahrt.d, March 2021



95

Commercial Demand

Shipping and Logistics	Events Coverage	Asset Management	Agriculture		
Delivering goods fast and efficiently	Democratizing sports, music, political and other events coverage	Inspecting infrastructure and other assets remotely	Enabling image- and data-driven farming		
Environmental Protection	Engineering	Transportation	Commercial scalabil • by access to the a • by less administra	airspace	
Expanding natural resources and wildlife monitoring	Improving construction project management	Exploring point-to-point passenger air travel	• by underlying reliable data		



Requirements and expectations to be met

Legal framework (EASA)



Reliable and safe provision of

- Services and
- Information

Commercial Demand



Commercial scalability is enabled

- by access to the airspace
- by less administrative effort
- by underlying reliable data

Other authorities



- Law enforcement
- cUAS
- Fire Service
- SAR



FRQ supports U-space regulation & specific operations

U-space regulation

Network Identification Who is where (US: RemoteID)

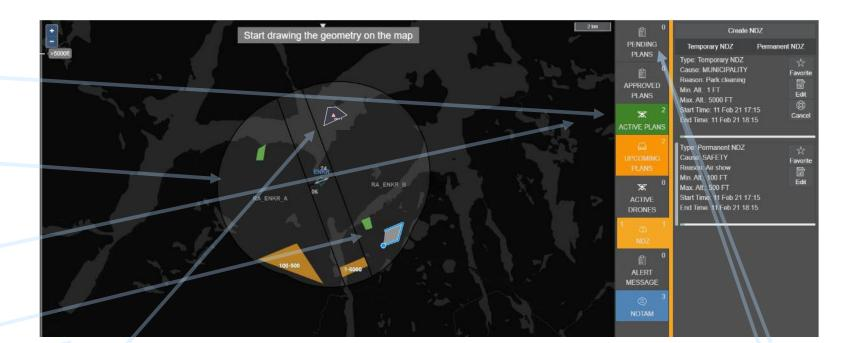
Geo-Awareness Conditions/Constraints/Zones

Flight Authorisation From service provider to oper.

Traffic Information Air situat. provided to operator

Weather Information Optional, incl. QNH






Specific Operations

... in an integrated approach.










Frequentis & Drones – Our Mission

Uniting the things that fly

How to ensure safe UAV operation in shared airspace





Uniting the things that fly

Seamless information exchange between all stakeholders





Integration of UTM and ATM systems: inter-agency UTM solution Demonstrating the fitness of a digital data exchange platform for cross-border drone operations



Part of the European U-Space initiative

Common operational picture - enabling Joint Operations / authority collaboration

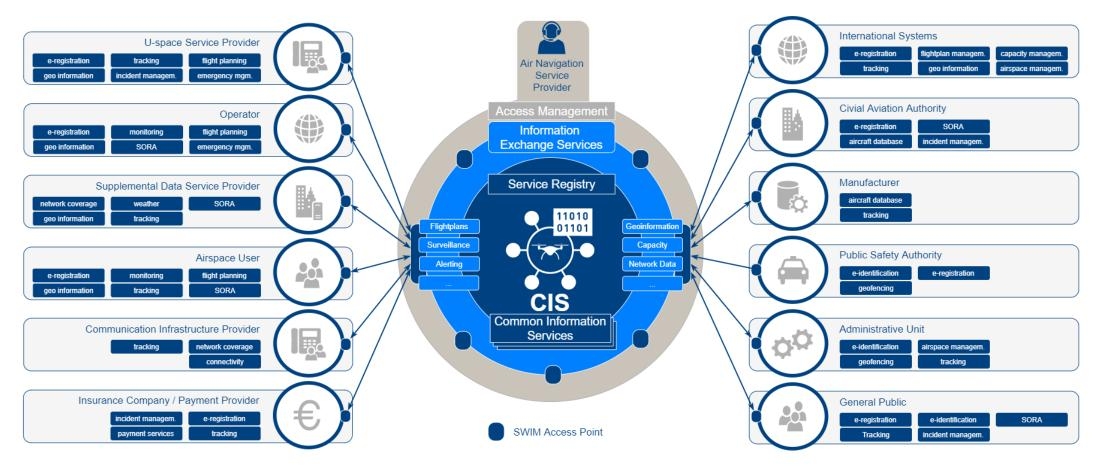


Public | © Frequentis AG 202



Utilizing existing infrastructure components to bridge UTM and ATM

Interoperability and standardization are key enabler to build the

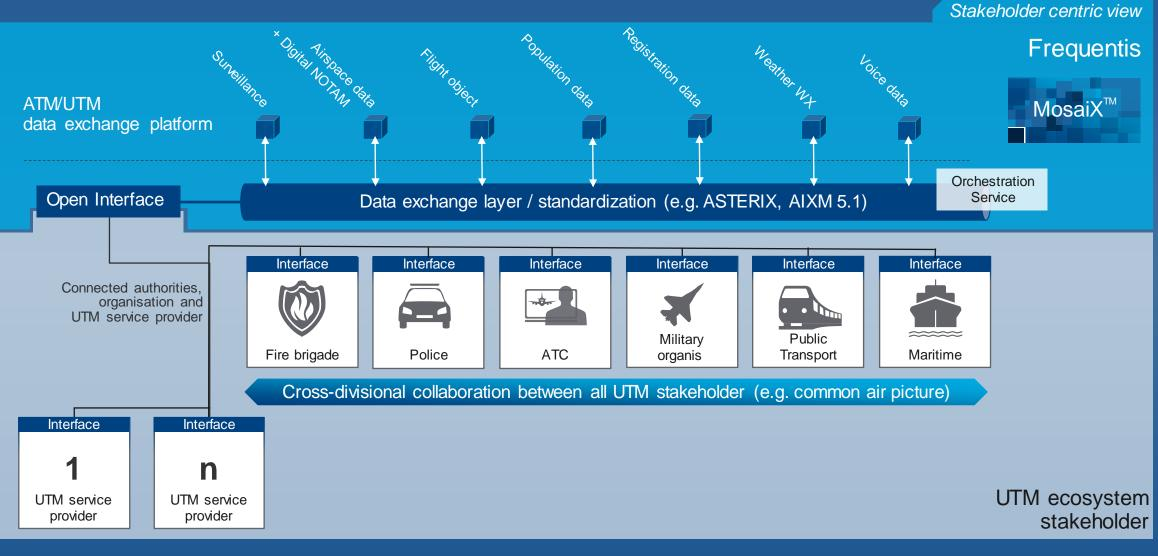


High Level design and architecture



UTM / ATM data exchange platform (MosaiX) Future proven and fully expandable system design





10 | Frequentis UTM solutions by Günter Graf/Roman Stickler

Public | © Frequentis AG 202

risited

novt



UAS utilisation in safety-critical environments


Air Traffic Management

Public Safety and Transport



Space agencies





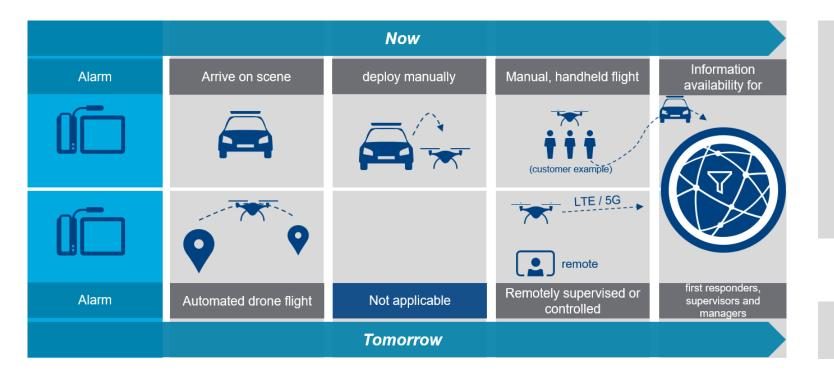


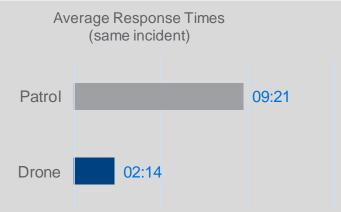
Drones in Public Safety

Example

Drones in Public Safety

Now and tomorrow



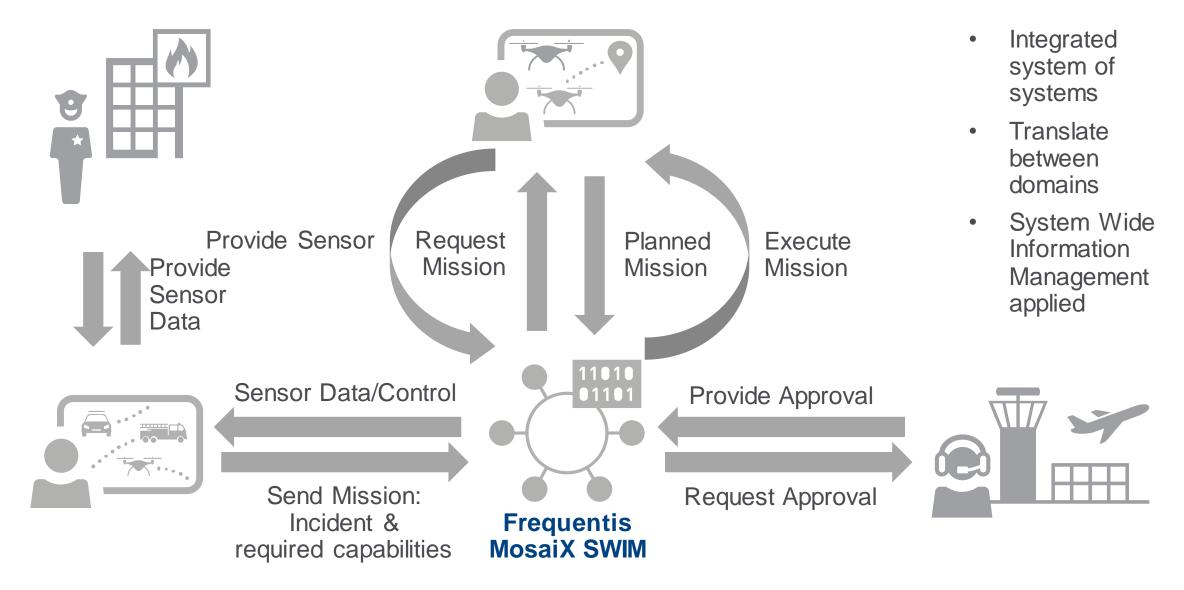


Drone beats patrol an average of 07:07

Source: Chalupa County (San Diego) Police (FIN); Evaluation of 970 missions



Current work - Integrated UAS Control & UTM in a public safety control center







Enabling to fly

Providing the complete ecosystem

Any aircraft	Any airspace	Any time	Any user	Any deployment
UTM integrated into ATM	U – Space Airspace Controlled-, uncontrolled Airspace		ATCO, Aircraft Pilot Drone Pilot, Commercial Operator, Law enforcement	Cloud based SaaS On premises

- Worldwide growth in the UTM sector
- Book your demonstration now!







Questions

and

Answers

Speakers



Matthias Gerlich <u>Matthias.GERLICH@frequentis.com</u>



Peter Gridling <u>Peter.GRIDLING@frequentis.com</u>



Gunter Graf <u>Guenter.GRAF@frequentis.com</u>



Roman Stickler <u>Roman.STICKLER@frequentis.com</u>

Thank you

Visit us: canso.org

